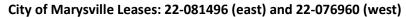
## Aquatic Lands Lease Area Evaluation by Ben Cooksey, Washington Department of Natural Resources

Yellow boundaries on the maps below identify piling ownership to the listed business partner/agency.

Purple dash is inner harbor line, red/yellow line is outer harbor line, all mapping is approximate. Starting from I-5 bridge in Steamboat Slough and working 'clockwise':




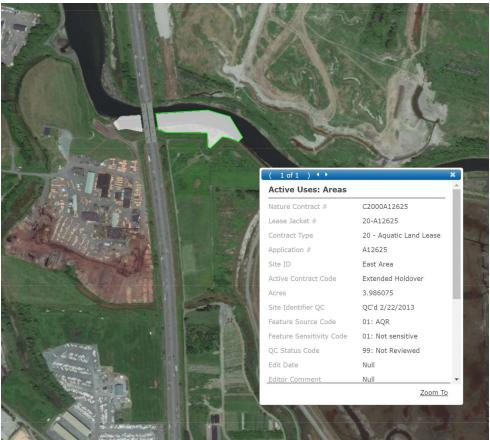




Piles with ESA ID #'s 9773 to 9862 are in the Leasehold boundaries

## **BUSE Timber Lease: 20-A12625**





Piles with ESA ID #'s 11410 to 11432 are in the Leasehold boundaries and privately owned

## Snohomish River Leases 20-A12647, 20-012270, 20-078590, 20-077513, 20-072559 (Railroad Ave / City of Everett)



